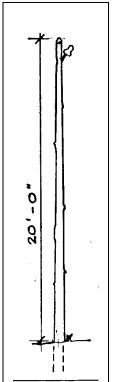
Right of Way Details on THE WESTERN & ATLANTIC RAILROAD

Dr. Edwin LeBron Matthews

TELEGRAPH



- The Augusta, Atlanta & Nashville Telegraph Company operated along the W. & A. R. R. Telegraph poles were 24 feet long, with 4 feet in the ground; they were 4 inches in diameter @ the smaller end (*Report of Chief Eng., W. & A., Oct. 11, 1850*).¹
- For a photograph of pole (ca. 1864), see George N. Barnard, *Photographic Views of Sherman's Campaign* (New York, New York: Dover Publications, 1977), p. 28.
- The office of the telegraph company was located on Alabama Street in Atlanta. By 1864 they were posting notices of telegraphs which could not be delivered for want of a proper address.²
- See Gordon Odegard, "Railroad line poles," *Model Railroader* 48 (October, 1981): 92-93.



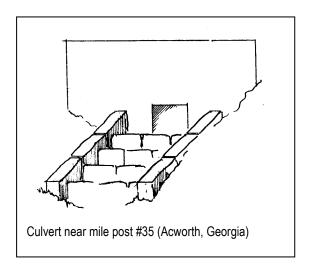
¹ James Houstoun Johnston, *The Western and Atlantic Railroad of the State of Georgia* (Atlanta, Georgia: Georgia Public Serice Commission, 1932), pp. 203-4.

² A. A. Hoehling, *Last Train from Atlanta* (New York, New York: Bonanza Books, 1958), p. 35.

Wednesday, February 18, 2015

5:09 AM

CULVERTS





5:09 AM

Wednesday, February 18, 2015

MILE POSTS




Figure 1—ZERO MILE POST OF THE W&A RAILROAD³

Western & Atlantic mile posts were "a square stone post about one foot in diameter and three foot high bearing the inscription 'W.&A.R.R. #00'" at Atlanta to #138 at Chattanooga. Each mile a new post was set (#11 still stands in Vinings).⁴

³ The Atlanta Journal (Monday, January 28, 1963), p. 12.

⁴ Franklin M. Garret, *Yesterday's Atlanta* (Miami, Florida: E. A. Seemann, 1974), p. 12.